

# Distant Early Warning System for Tsunamis A wide-area and multi-hazard approach

EGU General Assembly 2010 - Vienna, Austria

Martin Hammitzsch, Matthias Lendholt, Prof. Dr. Joachim Wächter GFZ German Research Centre for Geosciences

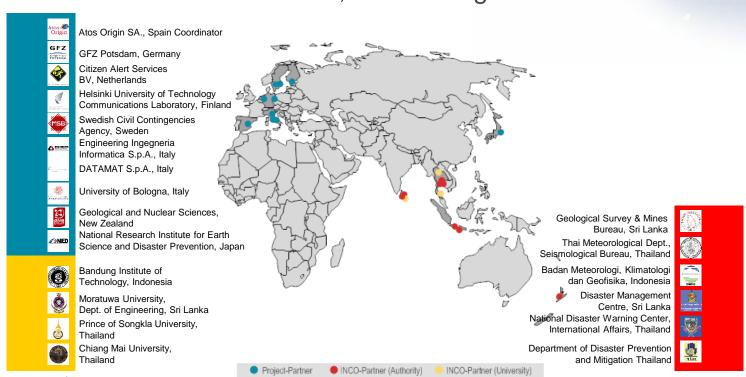
# www.dews-online.org





#### **DEWS – What is it?**

- European Union funded <u>research project</u>
  - EU partners (industry + research/HE institutions)
  - Partners in Indian Ocean, Pacific Region

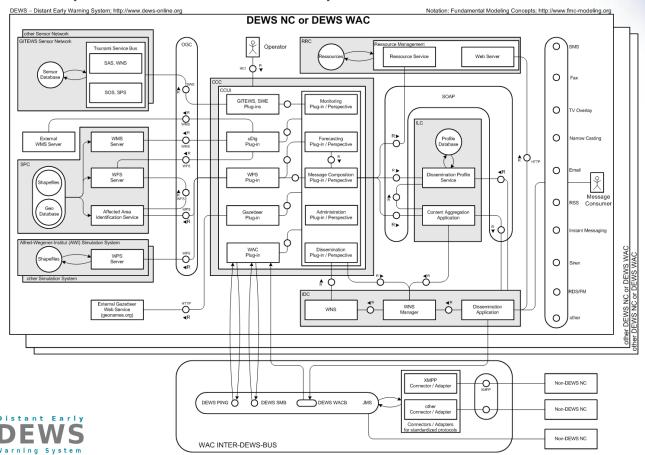






#### DEWS - What is it? ... contd.

- Complex system, software product
  - Open Standards and Open Source







#### **Challenges**

- New generation of open standard based early warning systems
- Reliable hazard detection and effective warning dissemination
- Multi-hazard approach: Application potential for all types of hazards
- Transferable to different geographic areas
- Modular architecture with standardised interfaces
- Upstream: Open integration platform for sensor systems
- Downstream: Information logistics and warning dissemination components
- Free and open source software wherever possible
- Existing open standards wherever possible





#### **Characteristics**

#### DEWS focuses on downstream

- Improving information logistics and multi-channel warning dissemination
- In a multilingual environment
- Sister project <u>GITEWS provides upstream</u>
  - Standard based distributed multi-sensor platform for tsunami detection
- Specifics
  - Rapid generation of warning messages
  - Rapid dissemination to responsible authorities and people at risk
  - Timely and in-depth information management understandable and reliable for people
  - International communication and warning exchange in the Indian Ocean region





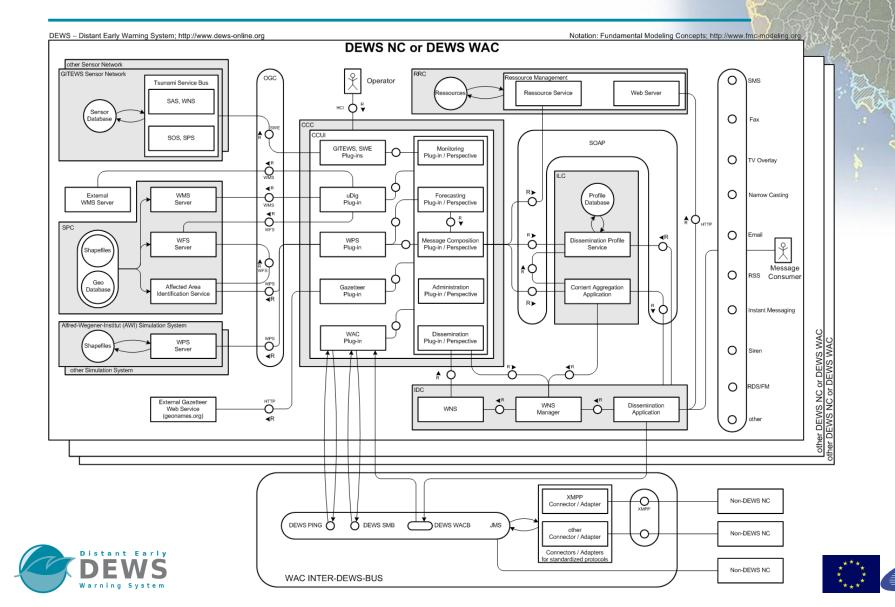
#### **DEWS** – Today and tomorrow

- Principal focus on
  - Tsunami
  - Early warning (authorities, emergency management forces, rescue services and the public)
  - Indian Ocean region (Indonesia, Thailand and Sri Lanka)
  - 3 National Centres and 1 Wide Area Centre
- Aims to follow
  - Other geological paradigms / hazards
    - Landslides
    - Floods
    - Volcanic eruptions
  - Other areas / regions
    - Mediterranean and connected seas

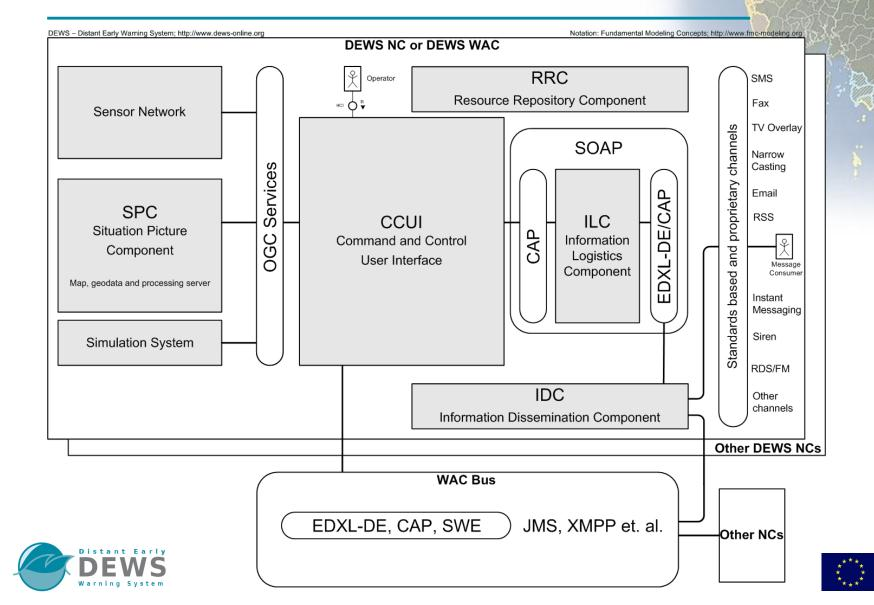




#### **Architecture**



#### **Architecture simplified**



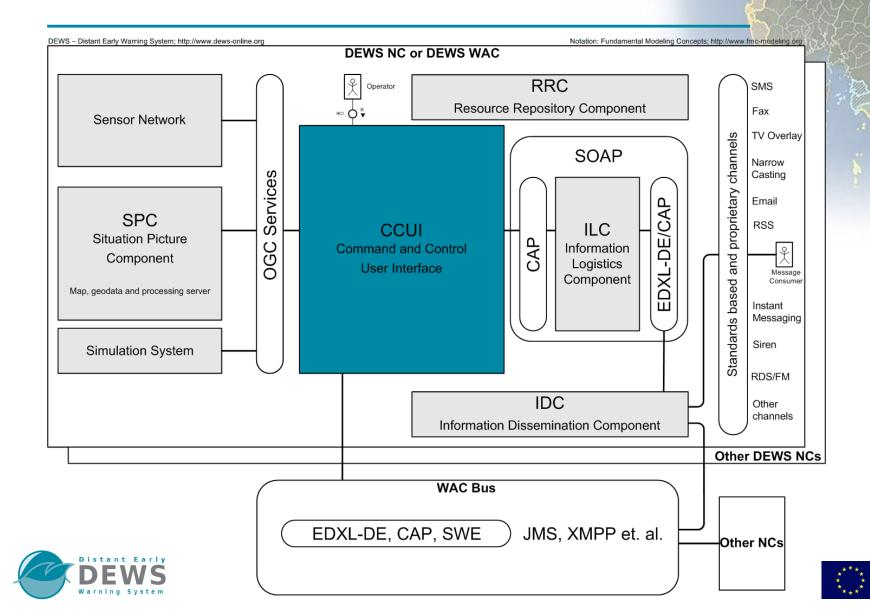
#### **Open Standards**

- OGC Open Geospatial Consortium
  - SWE (Sensor Web Enablement) Standards
    - SAS (Sensor Alert Service)
    - SOS (Sensor Observation Service)
    - WNS (Web Notification Service)
  - OWS (OpenGIS Web Service) Standards
    - WMS (Web Mapping Service)
    - WPS (Web Processing Service)
    - WFS (Web Feature Service)
- OASIS Org. for the Advancement of Structured Info. Standards
  - EM (Emergency Management) TC
    - CAP (Common Alerting Protocol)
    - EDXL-DE (Emergency Data Exchange Language Distribution Element)





#### **Command and Control User Interface**



#### CCUI contd.

- Key component of DEWS
- Application for OOD (operator on duty)
- Task oriented workflow
  - Monitoring
  - Forecasting
  - Message composition
  - Dissemination
  - Information logistics administration (user profiles, providers, preferences etc.)
- One perspective for each task

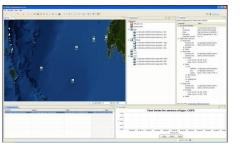




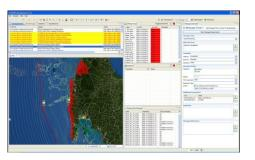
## Workflow – Perspectives of CCUI

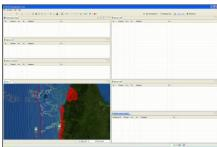


Forecasting Perspective Message Composition P. Disseminatior Perspective





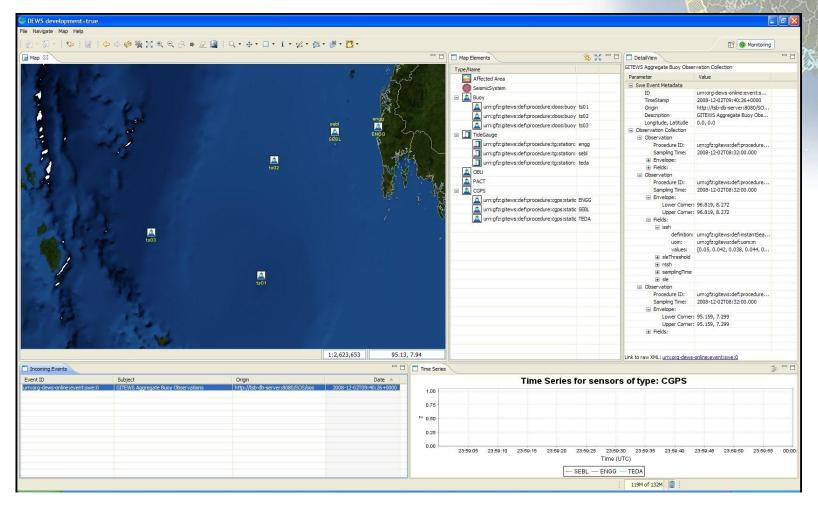






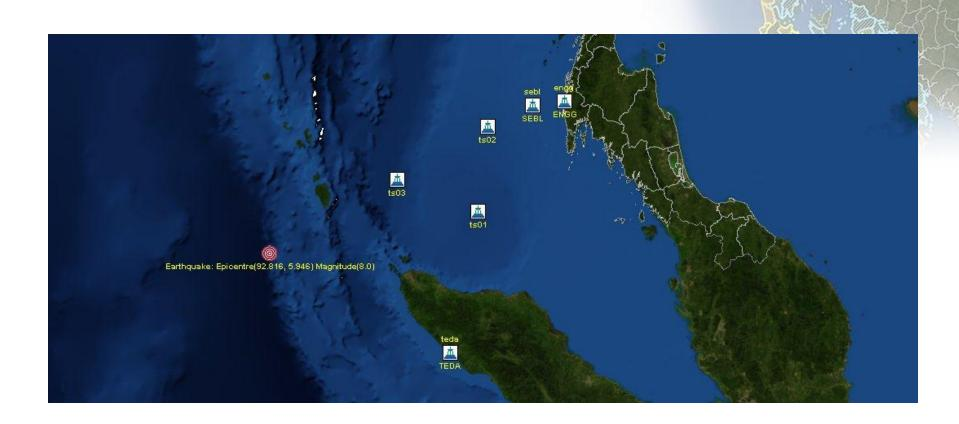


## **CCUI – Monitoring Perspective**



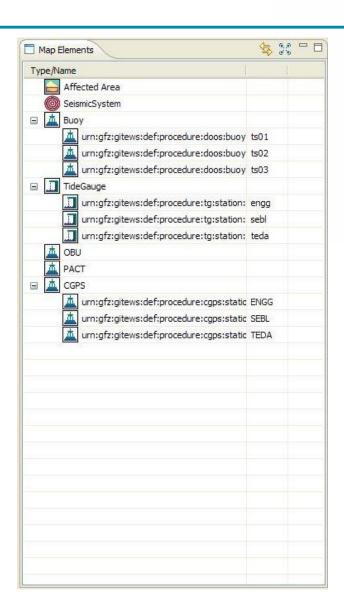

















		)).XC		
☐ Incoming Events				
Event ID	Subject	Origin		
um:ora-dews-online:event	GITEWS Addredate Buoy Observations	http://dews-dev.8080.		
urn:ora-dews-anline:event	GITEWS New Data Available Notification	http://dews-dev.8080.		
um:ora-dews-online:event	GITEWS Aggregate Buoy Observations	http://dews-dev:8080/		
um:ora-dews-online:event	GITEWS New Data Available Notification	http://dews-dev.8080.		
um:ora-dews-online:event	GITEWS Tide Gauge Observations	http://dews-dev/8080/		
um:ora-dews-online:event	GITEWS New Data Available Notification	http://dews-dev:8080/		
urn:org-dews-online:event:swe:30	GITEWS Tide Gauge Observations	http://dews-dev:8080/SOS		
urn:org-dews-online:event:swe:29	GITEWS New Data Available Notification	http://dews-dev:8080/SOS		
urn:org-dews-online:event:swe:28	GITEWS Aggregate Buoy Observations	http://dews-dev:8080/SO9		
urn:org-dews-online:event:swe:27	GITEWS New Data Available Notification	http://dews-dev:8080/SOS		
urn:org-dews-online:event:swe:26	GITEWS Tide Gauge Observations	http://dews-dev:8080/SOS		
urn:org-dews-online:event:swe:25	GITEWS New Data Available Notification	http://dews-dev:8080/SOS		
urn:org-dews-online:event:swe:24	GITEWS Aggregate Buoy Observations	http://dews-dev:8080/SOS		
urn:org-dews-online:event:swe:23	GITEWS New Data Available Notification	http://dews-dev:8080/SOS		
urpuara daun anlinavauantiawai??	CITEMIC Appropriate Pulsy Observations	http://down.dowonon/cnc		
(		2		



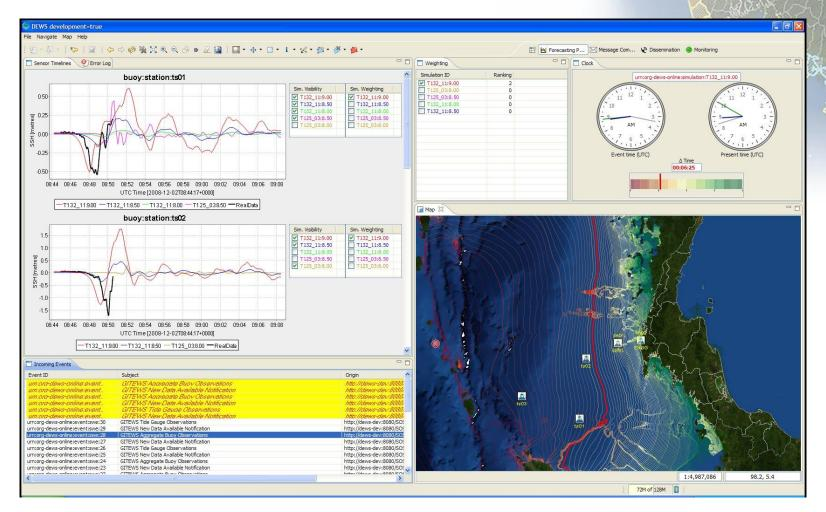








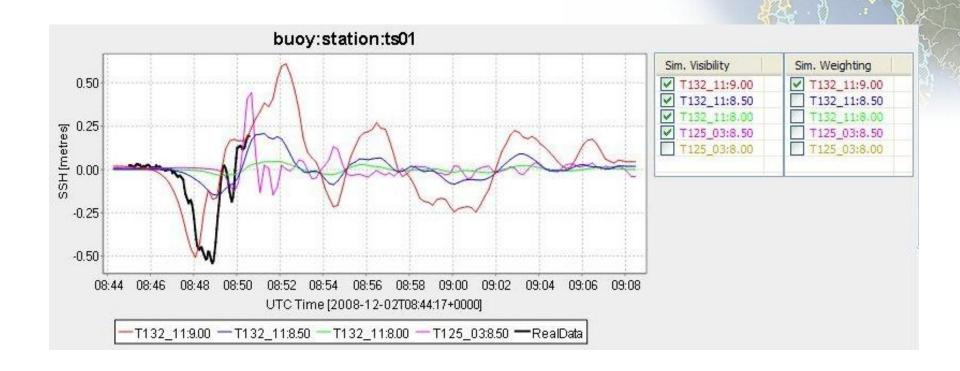
# **CCUI – Forecasting Perspective**







## CCUI - Forecasting Perspective cont'd







## **CCUI – Forecasting Perspective cont'd**

Simulation ID	Ranking	
T132_11:9.00	2	
T125_03:8.00	0	
T125_03:8.50	0	
T132_11:8.00	0	
T132_11:8.50	0	





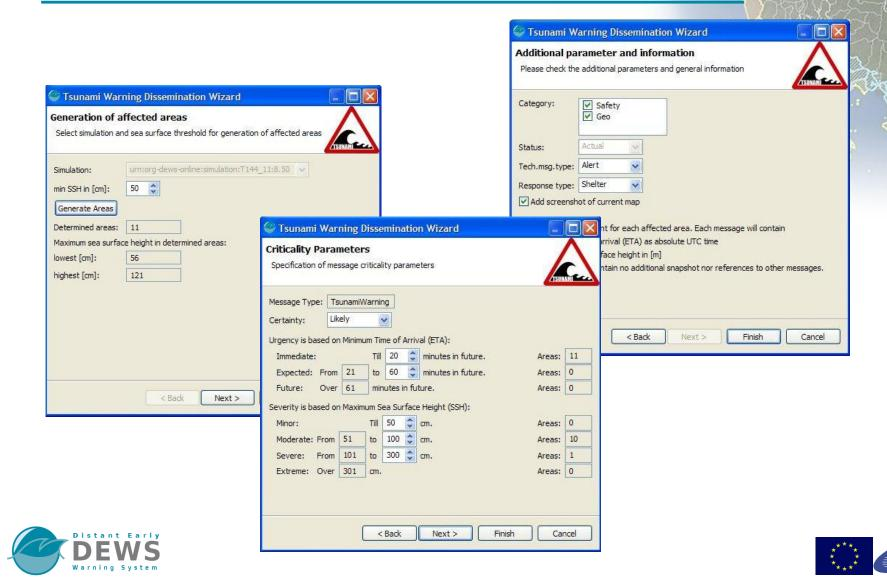
# **CCUI – Forecasting Perspective cont'd**



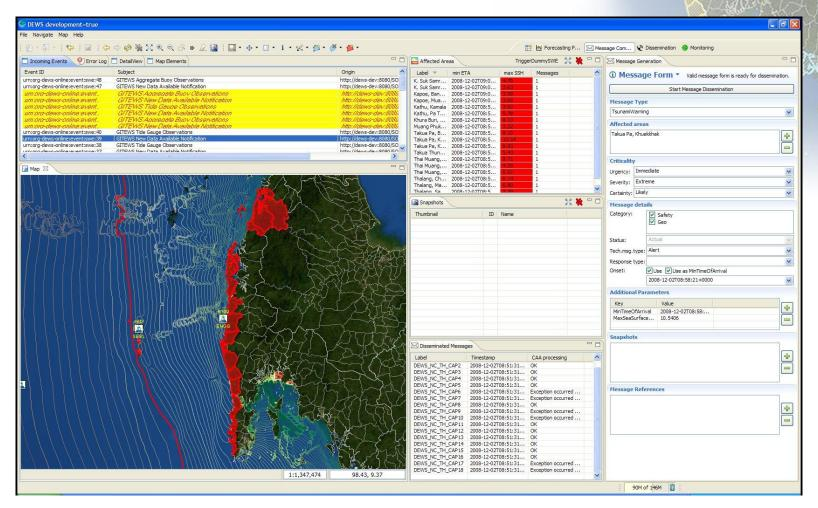




# **Tsunami Warning Dissemination Wizard**

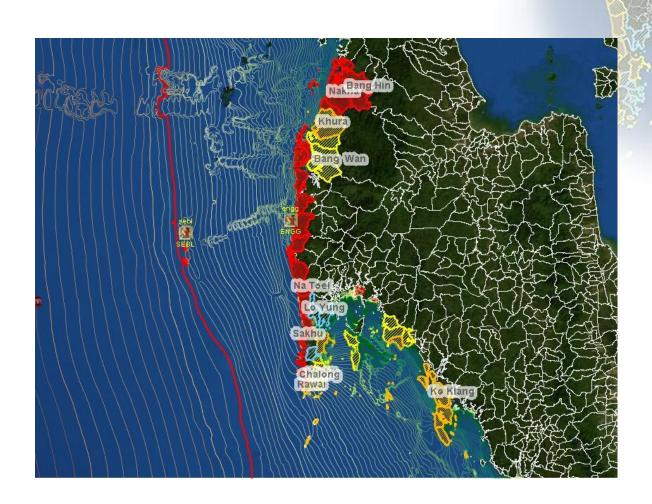


# **CCUI – Message Composition Perspective**



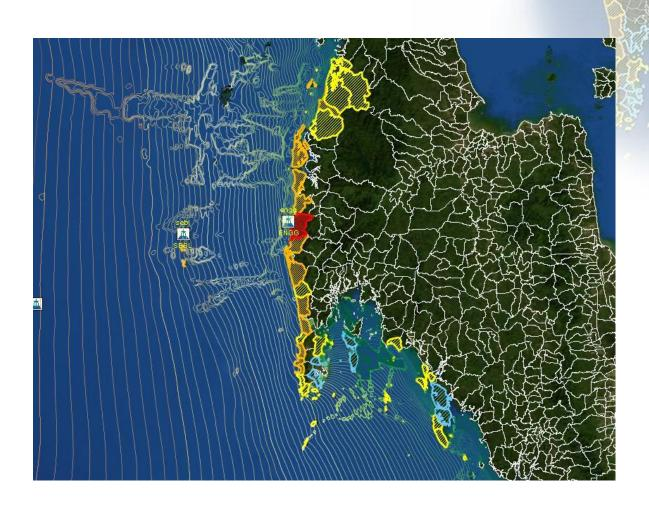


















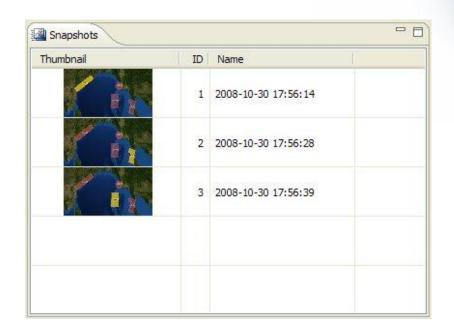




Label	min ETA	max SSH	Mes
Kapoe, Muang Klang	2008-11-26T12:02:55+	1.12	0
Takua Pa, Bang M	2008-11-26T11:22:16+	1.62	0
Thalang, Sakhu	2008-11-26T10:48:43+	0.48	0
Muang Krabi, Ao	2008-11-26T11:23:29+	0.56	0
Muang Phuket, Ka	2008-11-26T10:46:08+	0.27	0
Kapoe, Bang Hin	2008-11-26T12:00:00+	1.13	0
Muang Satun, Ko	2008-11-26T11:22:47+	0.34	0
Thai Muang, Lam	2008-11-26T11:02:18+	1.62	0
Muang Krabi, Kha	2008-11-26T12:12:47+	0.42	0
Takua Thung, Kho	2008-11-26T11:01:10+	1.03	0
Khura Buri, Khura	2008-11-26T11:46:05+	0.78	0
Muang Phuket, R	2008-11-26T10:44:09+	0.23	0
Takua Pa, Ko Kho	2008-11-26T11:20:47+	1.29	0















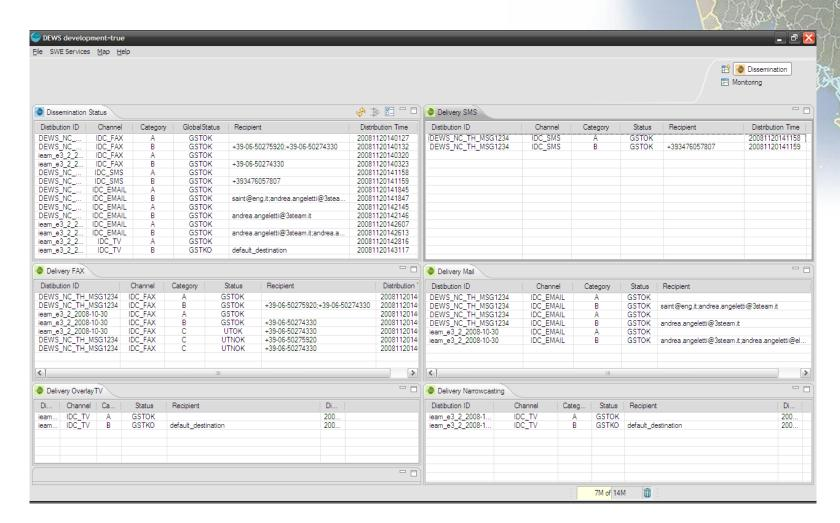


Label	Timestamp	CAA processing	^
DEWS_NC_TH_CAP2	2008-12-02T08:51:31	OK	
DEWS_NC_TH_CAP3	2008-12-02T08:51:31	OK	
DEWS_NC_TH_CAP4	2008-12-02T08:51:31	OK	
DEWS_NC_TH_CAP5	2008-12-02T08:51:31	OK	
DEWS_NC_TH_CAP6	2008-12-02T08:51:31	Exception occurred	
DEWS_NC_TH_CAP7	2008-12-02T08:51:31	Exception occurred	
DEWS_NC_TH_CAP8	2008-12-02T08:51:31	OK	
DEWS_NC_TH_CAP9	2008-12-02T08:51:31	Exception occurred	
DEWS_NC_TH_CAP10	2008-12-02T08:51:31	Exception occurred	
DEWS_NC_TH_CAP11	2008-12-02T08:51:31	OK	
DEWS_NC_TH_CAP12	2008-12-02T08:51:31	OK	
DEWS_NC_TH_CAP13	2008-12-02T08:51:31	OK	
DEWS_NC_TH_CAP14	2008-12-02T08:51:31	OK	
DEWS_NC_TH_CAP15	2008-12-02T08:51:31	OK	
DEWS_NC_TH_CAP16	2008-12-02T08:51:31	OK	
DEWS_NC_TH_CAP17	2008-12-02T08:51:31	Exception occurred	
DEWS_NC_TH_CAP18	2008-12-02T08:51:31	Exception occurred	1





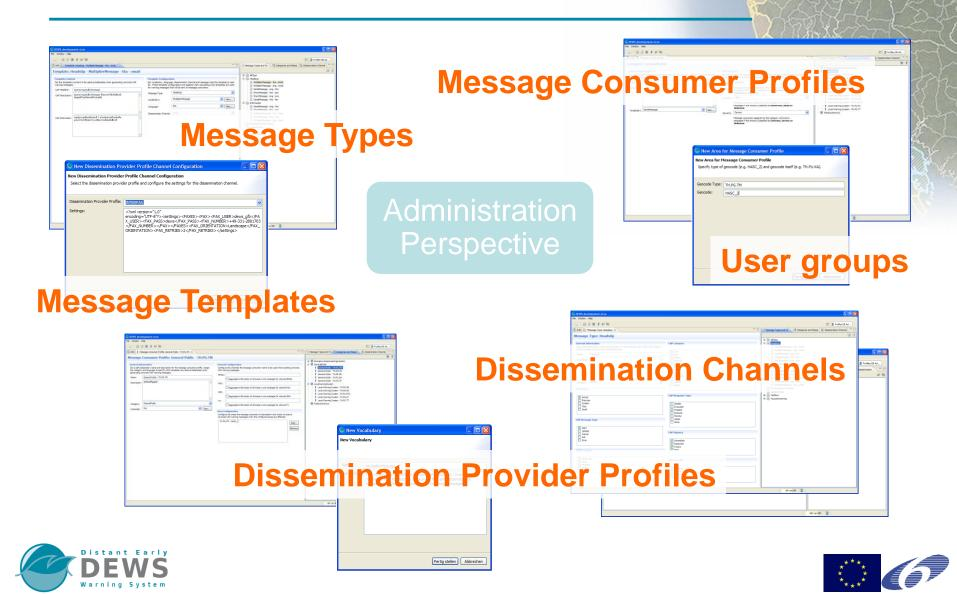
## **CCUI – Dissemination Perspective**



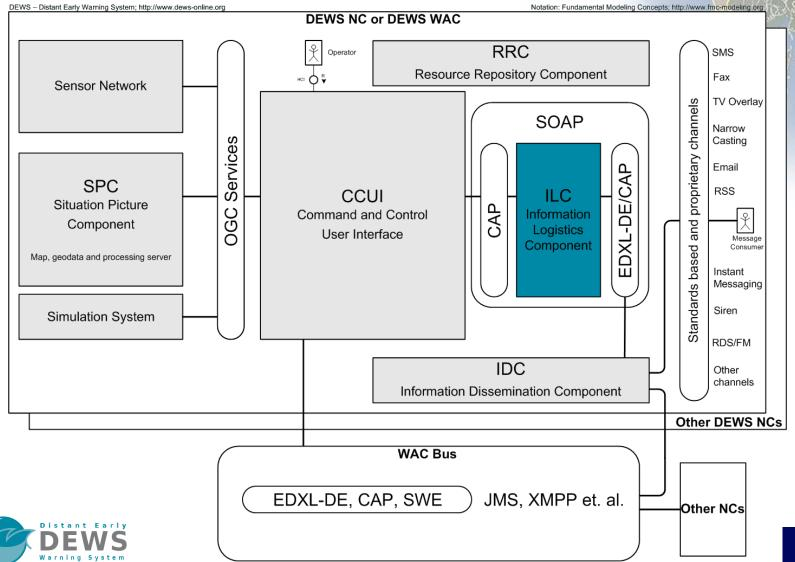




# **CCUI – Administration Perspective**

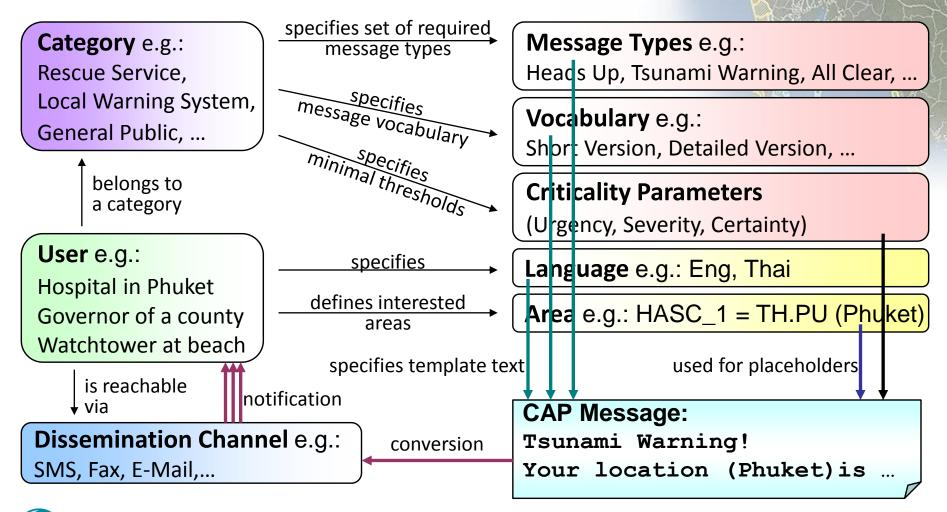


#### **Information Logistics**





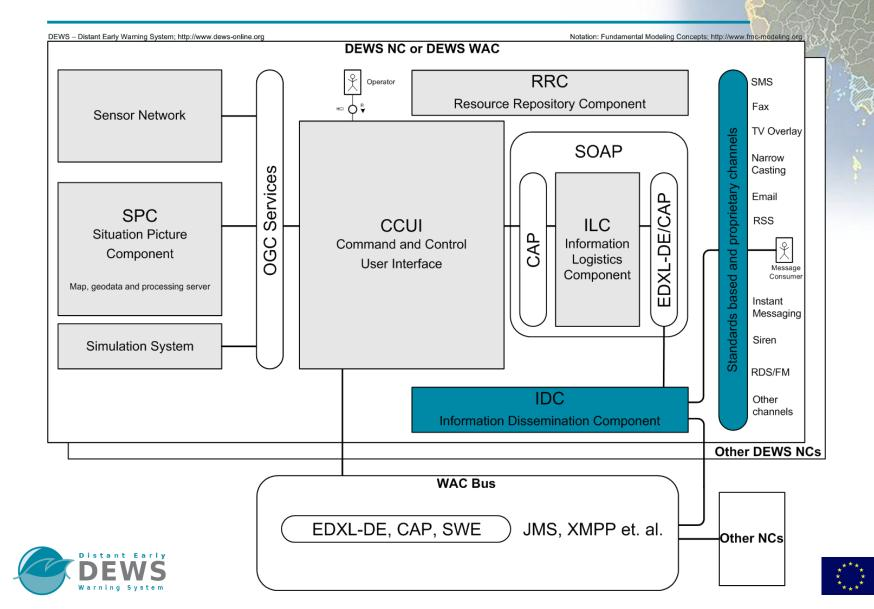
## Information Logistics contd.



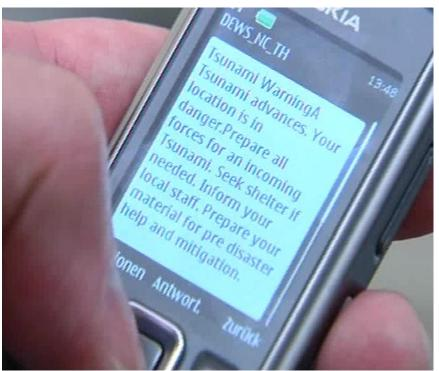


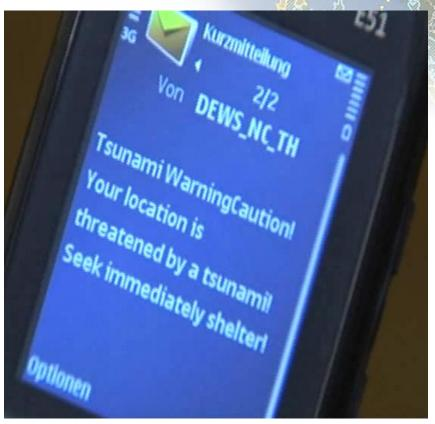


#### **Dissemination Channels**



#### **Dissemination - SMS**









# Dissemination – TV Overlay et. al.



Narrow Casting





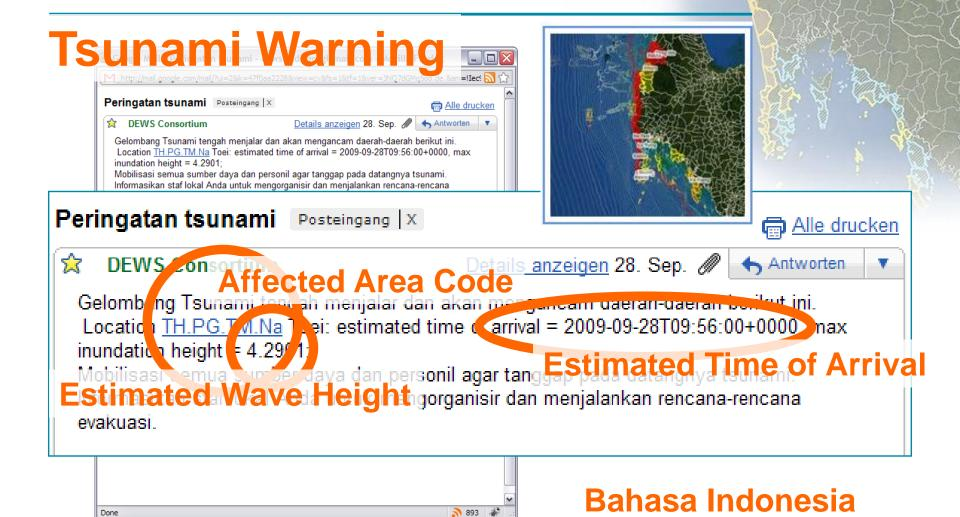
# **Dissemination – Facsimile**







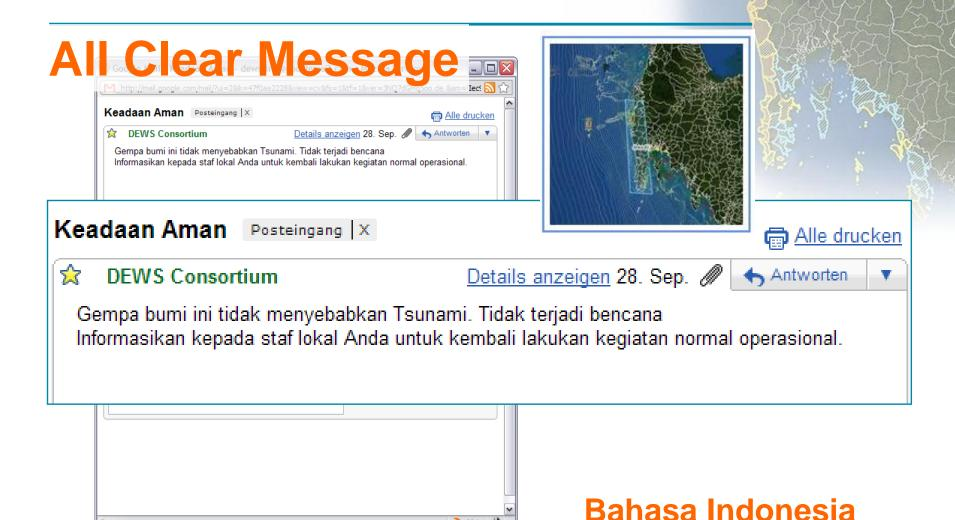
### **Dissemination – Email**







## Dissemination – Email contd.



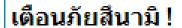




## Dissemination – Email contd.



เกิดสีนามิ ซึ่งจะมาถึง ณ บริเวณ TH.PG.TT.Khok Kloi: ณ เวลาประมาณ = 2009-09-28T09:55:42+0000. ความสงของคลื่นสงสด = 5.43: ระดบทรัพยากรและกำลังคนเพื่อรองรับภัยสีนามิที่จะเกิดขึ้น แจ้งเจ้าหน้าที่ท้องถิ่นให้จัดระบบและดำเนิ นการตามมาตรการการอพยพหนีภัย



Posteingang X





#### DFWS Consortium

Details anzeigen 28. Sep.







เกิดสีนามิ ซึ่งจะมาถึง ณ บริเวณ TH.PG.TT.Khok Kloj; ณ เวลาประมาณ = 2009-09-28T09:55:42+0000, ความสงของคลื่นสงสด = 5.43; ระดบทรัพยากรและกำลังคนเพื่อรองรับภัยสีนาบิที่จะเกิดขึ้น แจ้งเจ้าหน้าที่ท้องถิ่นให้จัดระบบและดำเนิ นการตามมาตรการการอพยพหนีภัย

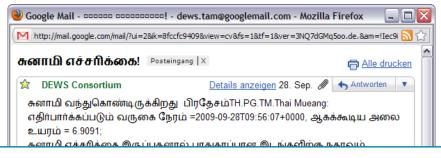
3 893

Phasa Thai

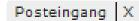




### Dissemination – Email contd.



#### சுனாபி எச்சரிக்கை!







#### DFWS Consortium

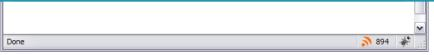
Details anzeigen 28. Sep. // Antworten





சுனாமி வந்துகொண்டிருக்கிறது பிரதேசம்TH.PG.TM.Thai Mueang: எதிர்பார்க்கப்படும் வருகை நேரம் =2009-09-28T09:56:07+0000, ஆகக்கூடிய அலை உயரம் = 6.9091;

சுனாமி எச்சரிக்கை இருப்பதனால் பாதுகாப்பான இடங்களிற்கு நகரவும். உள்ளூர் அலுவலர்க்கு அறிவிக்கவும். வெளியேற்று நடவடிக்கைகளை பின்பற்றவும்.



**Tamil** 





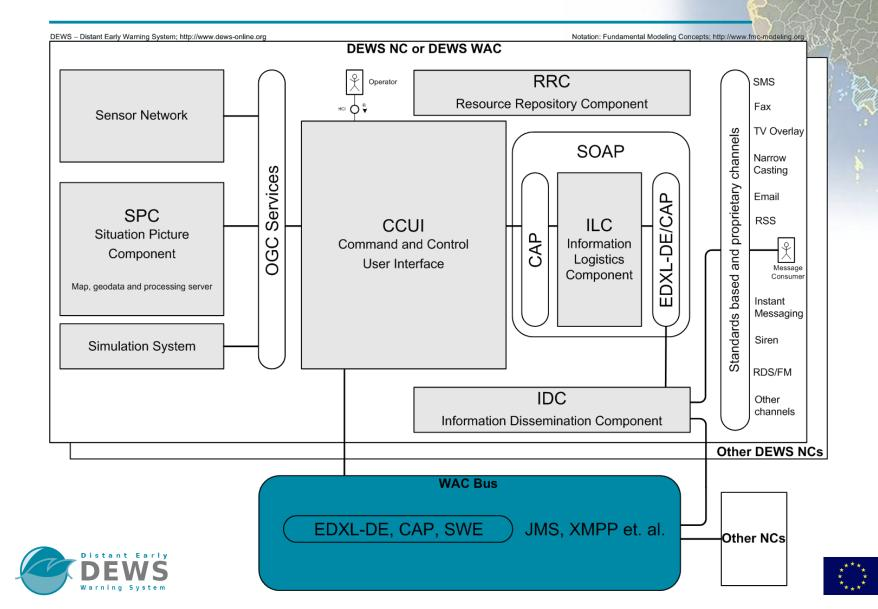
### Dissemination Channels contd.

- Channels of many different kinds
  - SMS
  - TV Overlay and Narrow Casting
  - Facsimile
  - Email
  - RSS feeds
  - Instant Messaging
  - Sirens / siren networks
  - Voice via FM broadcast
  - Other channels

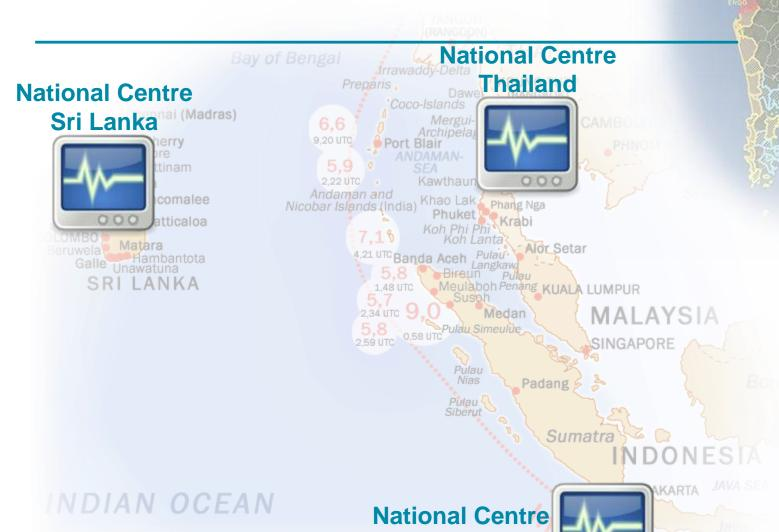




### Wide Area Centre and WAC Bus



### **DEWS National Centres**



Indonesia





### Wide Area Centre Infrastructure



# Earthquake Event / SSH Anomaly





Preparis Dawe Chailand

Coco-Islands

MerguiArchipelar
ANDAMANSEA

2,22 utc Kawthaun
Andaman and
Nicobar Islands (India)

Khao Lak
Phang Nga
Phuket
Kab Phi Pri Krabi

Bireun Pulau
Meulaboh Penang KUALA LUMPUR
Suseh

2,34 UTC 9

Medan

MALAYSIA

SINGAPORE

Pulau
Nias

Padang

Alor Setar

**National Centre** 

Pulau Siberut

National Centre Indonesia



Sumatra



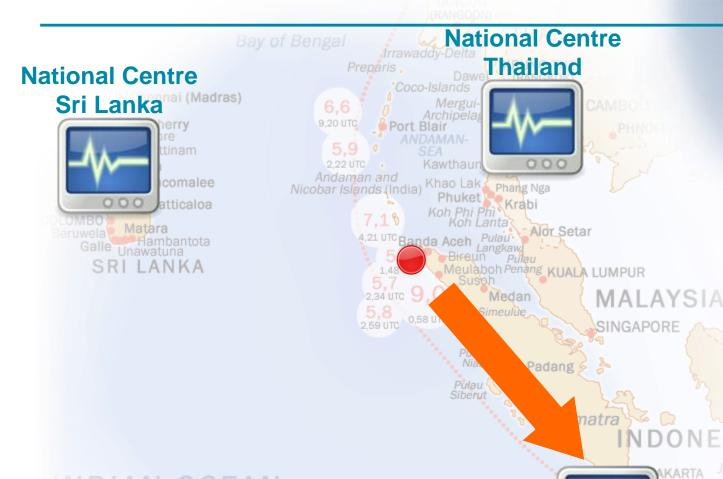
**Wide Area Centre** 







# **Measurement of Event by NC**



**National Centre** 

Indonesia

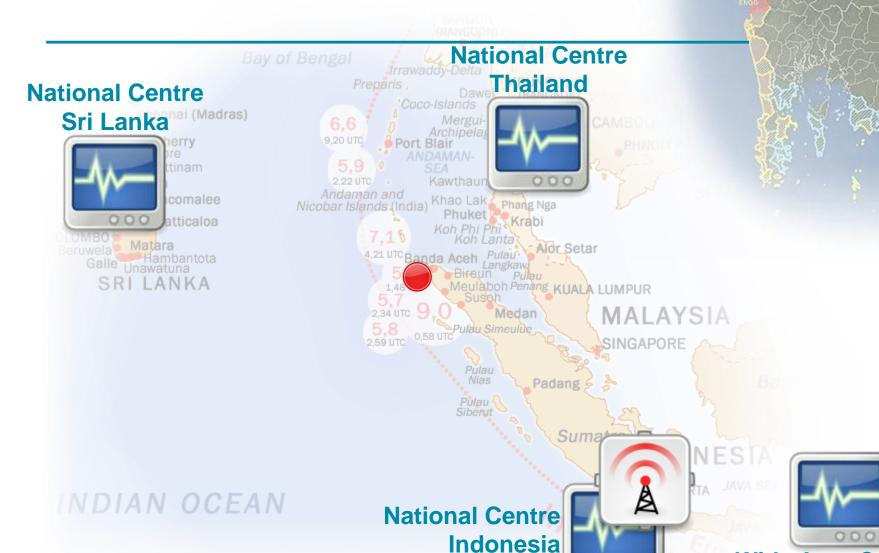
INDIAN OCEAN







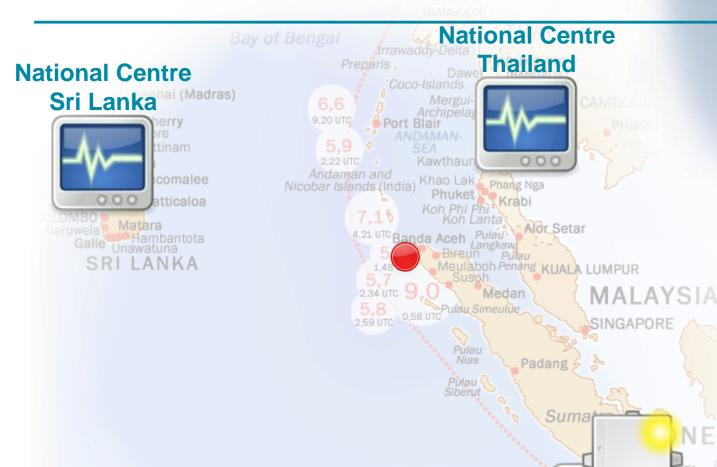
### **Dissemination on National Level**



**Wide Area Centre** 



# **Generation of SMB by NC**



**National Centre** 

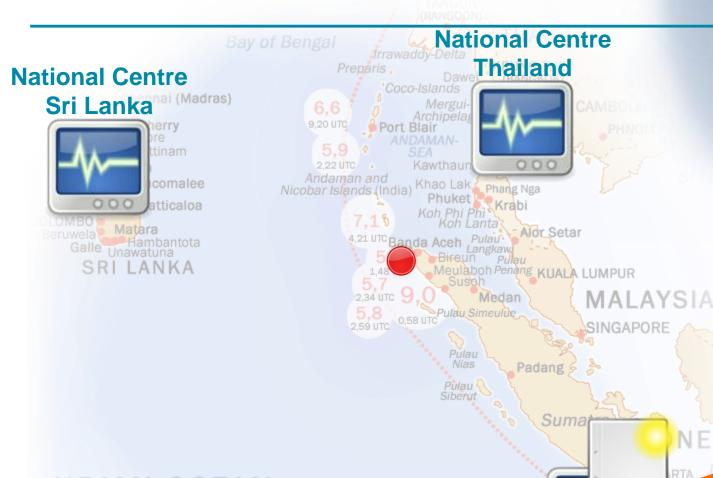
Indonesia







# **Delivery of SMB to WAC**



**National Centre** 

Indonesia







# Forwarding of SMB to NCs



# **Generation of WACB by WAC**

2,34 UTC





**National Centre Thailand** Mergui-Khao Lak Phang Nga Phuket 4,21 UTC Banda Aceh Meulaboh Penang KUALA LUMPUR Medan MALAYSIA

INDIAN OCEAN





Sumatra

Padang

SINGAPORE







# **Delivery of WACB to NCs**



### **Dissemination on National Level**





**National Centre Thailand** Mergui-Khao Lak Phuket 4,21 UTC Banda Aceh Meulaboh Penang KUALA LUMPUR Medan MALAYSIA 2,34 UTC SINGAPORE Padang

INDIAN OCEAN





Sumatra









# Distant Early Warning System for Tsunamis A wide-area and multi-hazard approach

EGU General Assembly 2010 - Vienna, Austria

Martin Hammitzsch, Matthias Lendholt, Prof. Dr. Joachim Wächter GFZ German Research Centre for Geosciences

# www.dews-online.org



